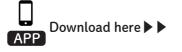




### Safety tips







A convenient app for obtaining information on disasters in Japan.







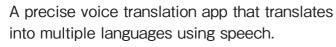
### VoiceTra<sup>®</sup>



















### NHK WORLD-JAPAN







News from NHK, plus emergency information on earthquakes and tsunamis.





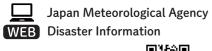
## ► Key Websites



On PC or Smartphone!



















**NHK WORLD-JAPAN** 

https://www3.nhk.or.jp/nhkworld/ en/multilingual links/



#### Released by: Cabinet Office

https://www.data.jma.go.jp/

multi/index.html?lang=en

Supervision and cooperation: Ministry of Internal Affairs and Communications; Fire and Disaster Management Agency; Ministry of Land, Infrastructure, Transport and Tourism; Japan Tourism Agency; Japan Meteorological Agency

\*App and website information is current as of the end of August, 2024



## Prepare for Natural Disasters in Japan

**English** 

# Helpful Apps and **Websites in the Event** Multilingual Of Disaster

Put this up in an easily seen location for convenience.













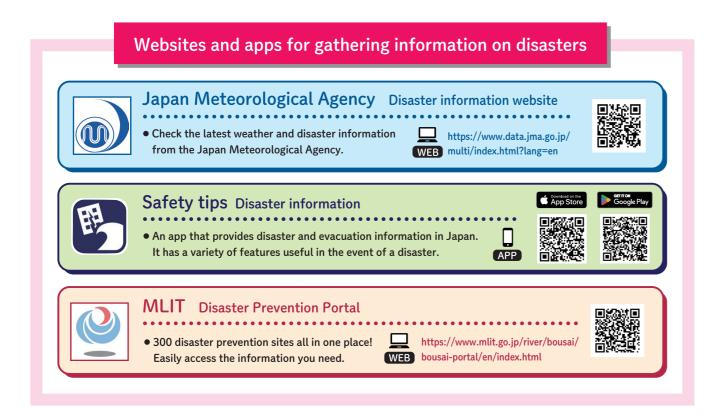






# When Disaster Strikes!

- (1) Gather information on the disaster
- (2) Move to a safe location



### Earthquakes or Tsunamis

Information on earthquakes and tsunamis
 (Beware of tsunamis when an earthquake occurs at sea)







Japan Meteorological Agency
WEB

Earthquake information



Safety tips
APP

Earthquake information



Japan Meteorological Agency WEB

Tsunami warning / advisory



MLIT Disaster Prevention Portal WEB

Useful Information During a Disaster [Damage Status]

### **Volcanic Eruptions**

forecast

Information on volcanic eruptions



Japan Meteorological Agency WEB Volcanic warning /



Safety tips

APP

Volcanic

warning



WEB

MLIT Disaster Prevention Portal Useful Information During a Disaster [Damage Status]

### Typhoons, Heavy Rain, or Heavy Snow

Information on wind, rain, and snow



Japan Meteorological Agency WEB Weather warning / advisory



Safety tips

APP

Weather
Information



WEB
MLIT Disaster
Prevention Portal
Useful Information
During a Disaster
[Weather Status]

Landslide and flooding hazard level



Japan Meteorological Agency WEB

Real-time Risk Map: Landslide, Inundation, Flood







MLIT Disaster Prevention Portal WEB

Useful Information During a Disaster [Weather Status]

**▶** Disaster Information for River

### When Experiencing Troubles or Moving to a Safe Location

Request help in Japanese



Safety tips APP
Communication Cards



VoiceTra® APP

Voice translation/text translation

Evacuation shelters



Safety tips APP

**Evacuation information Emergency Shelters** 

Go to "Nationwide Evacuation Shelter Guide" app

Trains, flights, and road conditions



MLIT Disaster Prevention Portal WEB

Useful Information During a Disaster [Traffic and Logistics Info]